ISSN:

Print - 2277 - 0593 Online - 2315 - 7461 © **FUNAAB 2018** Journal of Natural Science, Engineering and Technology

POPULATION DISTRIBUTION AND DIVERSITY OF Pycnanthus angolensis IN RAINFOREST SOUTHWEST, NIGERIA

*1O. A. BELLO AND 2A.O. AKINYELE

- ¹Department of Biology, Osun State College of Education, Ila-Orangun, Osun State, Nigeria
- ²Department of Forest Resources Management, University of Ibadan, Nigeria
- *Corresponding Author:nikebello73@gmail.com

ABSTRACT

Population distributionof *Pycnanthus. angolensis* was carried out in two locations of three States (Osun, Ekiti and Oyo) due to abundance and availability using direct enumeration. A total of 58 stands of plant viz Osun state 58.93%, Ekiti State 28.57% and Oyo State 12.50% were assessed. Variation occurred within each State (Osun State: Ila 32.35% >20.59% Olooyo and Mojapa, Gbongan 17.65%, Ile Ogbo 5.88% and least in Ajaba (2.94%). In Ekiti State, Osan 43.75% > Otun 31.25%. > 25% Ayetoro Ekiti. In Oyo State, Adewumi, 28.57% > 14.29 % > Idito, Erumu, Sapara (U.I), Mosque (U.I) and Amina (U.I), 39 juvenile and 19 mature trees (flowering and fruiting) varied in ratios 30:6 Osun State, 9:7 Ekiti State and 0:6 Oyo state respectively. Osun State had the highest number of juvenile trees (30), 9 in Ekiti State and zero juvenile in Oyo state. Ekiti State had the highest number of mature tree 7 > Oyo and Osun (6). Osun State had greater number of juvenile trees than Ekiti and Oyo States. *P. angolensis* was found growing in fallow or abandoned land, marshy areas, farmland, river side, new site areas and Quarters. *P. angolensis* could be found on different habitats among the States and within the States. Given the high rate of forest destruction in the country, there is need to ensure sustainable conservation of the forest area to avoid further destruction by provision of alternative means of livelihood for the local population so as to reduce their dependence on these forest.

Keywords: Population density, Diversity, Rainforest, Pycnanthus angolensis, Nigeria

INTRODUCTION

A forest is a natural resource of multiple values, oftentimes, estimated from the stand point of population density or standing volume of timber tree species present, while ignoring the more valuable non-timber species (Udo *et al.*, 2009). The Nigerian forest is predominantly a rainforest occupying only 9.7% (95 372 km²) of the country's land area of 983 213 km² (Onyekwelu *et al.*, 2005). The tropical rainforest is the most biologically diverse terrestrial ecosystem on

earth (Jacob, 2012). It is also a complex community whose framework is provided by trees of many sizes, form and species. Trees are often the most conspicuous plant life form in a tropical rain forest. Upon the framework of these trees and within the microclimate of the canopy of the trees, grow a wide range of other kinds of plants such as epiphytes, strangling plants, climbers, and saprophytes. Unfortunately, only a fragment of the country's tropical rainforest (21% of the rainforest ecosystem and 2% of the

country's land mass) has been constituted into forest reserves (Udo et al., 2009).

Nigeria has one of the highest rates of deforestation (3.3 percent/year) in the world (Sodhi et al., 2004). Between 1990 and 2000, the country has lost some 6.1 million hectares or 35.7 percent of its original forest covers. Currently, since 2000 Nigeria has been losing an average of 11 percent of its primary forests per year that doubles the rate of the 1990s (Mongabey.org). These figures give Nigeria the dubious distinction of having the highest deforestation rate of natural forest on the planet, consequently our pristine ecosystems have been significantly altered (Turner, 2001) with severe consequences on biodiversity, soil and climate (Udofia et al., 2011) The need to conserve the remaining areas of tropical rainforest cannot be over emphasized given the high rate of forest destruction, degradation and fragmentation threatening the survival of both fauna and flora species in the country. As efforts are geared towards preventing the utter destruction of our ecosystem and ensuring the conservation of its rich biodiversity, adequate quantitative and qualitative ecological data of the flora and fauna species is imperative.

Such data is needed for effective and realistic conservation strategies. The required ecological data include species composition, and abundance of species. This study was therefore carried out to assess the diversity and population of *Pycnanthus angolensis* in the study area. The data obtained may serve as a basis for formulating strategies for sustainable management of the forest and other similar forest tracts in the country.

MATERIALS AND METHODS

Procedures for Data Collection

Three States were selected randomly from the rain forest areas of the South West, Nigeria. Oyo, Ekiti and Osun States were purposively selected due to the availability and abundance of the plant.

DATA COLLECTION AND ANALY-SIS

Data were collected through direct enumeration of all trees within each selected State. The total number of stands per location per State, percentage frequency (%), habitat (lowland, upland, fallow land, farm, and river side), number of stand with flowering and fruiting within each selected State were investigated. Data collected were analysed using descriptive statistics such as pie chart and results were presented in tables and chart.

RESULTS

The population distribution of *P. angolensis* across three selected states was presented in Table 1. A Total of fifty-eight (58) stands of P. angolensis were distributed across the selected states. The table revealed that highest population was found in Osun state, followed by Ekiti state, with 58.93, 28.57% respectively. The least population distribution was found in Oyo state with 12.50%. This indicated that Osun State had the highest population of *P. angolensis*. Population varied within each state in Osun state, the highest population 32.35% in IIa followed by 20.59% in Olooyo and Mojapa, 17.65% in Gbongan, 5.88% in He Ogbo while the least tree was found in Ajaba (2.94%) (Figure 2).

In Ekiti state, Osan had the highest populaleast population distribution 25% was found in Ayetoro Ekiti (Figure 4.3). In Oyo (U.I) and Amina (U.I) (Figure 1).

state, the highest population 28.57% in tion 43.75% followed by Otun 31.25%. The Adewumi, while the least tree (14.29 %) was found in Idito, Erumu, Sapara (U.I), Mosque

Table 1: Population Distribution of *P. angolensis* across Selected States

Location	Number of Stand/ Percenentage (%)	Total/ Percentag (%)	Maturity/ e Trees Status	Flower- ing	Fruiting	Habitat
OSUN STATE						
lle ogbo	2 (5.88)	34	Juvenile			Abandoned
Oloyo village	7 (20.59)		Juvenile			Fallow/ aban- doned
Mojapa village	7 (20.59)	Juvenile				Fallow/ aban- doned
Gbongan	6 (17.65)		2 Mature 4 Juvenile			Fallow land, Farm land, fallow land.
Ajaba Road	1 (2.94)		Mature			Marshy area/ farmland
lla	11(32.35)		1 Mature 10 Juvenile			Farmland/ Riverside
EKITI STATE						
Osan	7(43.75)		4 Mature			River side/
_			3 Juvenile			fallow land
Otun	5 (31.25)	16 (28.57)	2 Mature 3 Juvenile			River side/ abandoned land/ fallow land
Ayetoro	4 (25)		1 Mature 3 Juvenile			New site area/ fallow/ river side
OYO STATE						
Erumu	1(14.29)		Mature			Marshy Area
Idito	1(14.29)		Mature			Farm land /
	0 (00 57)					New site area
Adewumi	2 (28.57)		Mature			New site area
Sapara road	1 (14.29)	7 (40 50)	Mature			Farm land
Amina	1 (14.29)	7 (12.50)	Mature			Quarters

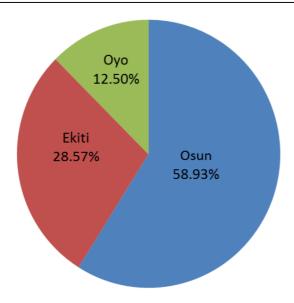


Figure 1: Morphological variation in the natural population of *P.angolensis*

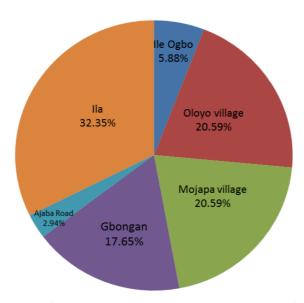


Figure 2: Distribution of P. angolensis in Osun study area

The tree status varied across the states from juvenile to maturity. A total of thirty-nine (39) trees of *P. angolensis* existed as juvenile and nineteen (19) as mature trees (flowering and fruiting). However, tree status varied in ratios 30:6 in Osun state, 9:7 in Ekiti state

and 0:6 in Oyo state respectively. The highest 30 juvenile trees were found in Osun state, the least juvenile 9 in Ekiti state and no juvenile was found in Oyo state. The highest mature tree (7) was found in Ekiti state while the lowest mature tree (6) was recorded from

Oyo and Osun states respectively. This indicated that Osun State had more juvenile trees than Ekiti and Oyo States and seven (7) mature trees in Ekiti state.

P. angolensis was found growing in fallow or abandoned land, marshy areas, farmland, river side, new site areas and Quarters. In

Osun State, it was found growing on abandoned or fallow land and farmland. It was found growing in river side and new site areas in Ekiti State while it was found growing on farm land, new site, river side and quarters. This indicated that *P. angolensis* could be found on different habitats among the States and within the States.

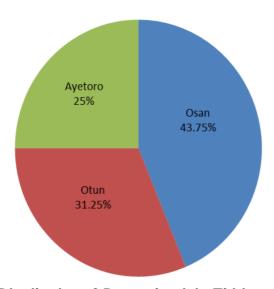


Figure 3: Distribution of P. angolensis in Ekiti study area

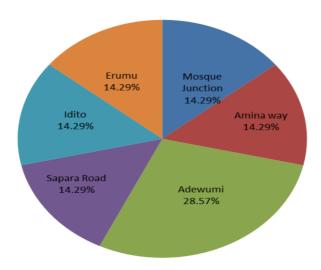


Figure 4: Distribution of P. angolensis in Oyo study area

CONCLUSION

The study concluded that this species has been exploited so heavily in the past that it is now sparsely found in some locations of the study area but deeply populated in Osun State with juvenile trees. Secondly, due to loss of its habitat by deforestation and encroachment of land for cultivation, its population is on the decline towards extinction. Therefore, the current study recommends the conservation of the remaining populations of targeted plant through active participation of local communities. Furthermore, afforestation and re-afforestation programs should be timely carried out in the area to restore the degraded ecosystem.

REFERENCES

Adekunle V.A.J., Olagoke A.O., and Ogundare L.F., 2010, Logging impacts in Tropical lowland humid forest on trees species diversity and environmental conservation, *Journal of Sustainable Forestry*, 29: 517-538 http://dx.doi.org/10.1080/10549811.2010.489923

Bhat, G.S., Chauhan, P.S., 2002, Provenance variation in seed and seedling traits of *Albizia lebbeck* Benth. *J. Tree Sci*, 21(1and 2): 52-57.

Elmagboul H, Mahgoup S, Eldoma A 2014. Variation in seed morphometric characteristics and germination of *Acacia tortilis* subspecies *raddiana* and subspecies *spirocarpa* among three provenances in Sudan. *Global J. Bio-Sci. Biotechnol.* 3(2): 191-196.

Ginwal HS, Phartyal SS, Rawat PS, Srivastava RL 2005. Seed source variation in morphology, germination and seedling growth of *Jatropha curcas* linn in central India. *Silvae Genet*ica. 54(2): 76–79

Jacob D.E., 2012, Population and Habitat Assessment of Sclater's Guenon (Cercopithecus sclateri, Pocock 1904), In Ikot Uso Akpan Community Forest, Itam, Akwa Ibom State, Nigeria, An Unpublished M.Sc. Thesis submitted to the University of Uyo, Uyo, pp.116

Magurran A.E., 1988, Ecological Diversity and its measurement Chapman and Hill Publication, London, pp.384 http://dx.doi.org/10.1007/978-94-015-7358-0 Mongabey.org, Nigeria, Accessed 11th January, 2012.

Nath O.C., Arunachalam A., Khan M.I., Arunachalam K., Barhuiya A.R., 2005, Vegetation analysis and tree population structure of tropical wet evergreen forest in Namdapha National Park, Northeast India, Biodiversity and Conservation, 14: 2109-2136 http://dx.doi.org/10.1007/s10531-004-4361-1

Offiong M.O., Udofia S.I., Etuk I.M., 2011, Sustainable Management of Edible Non-Timber Forest Products (NTFPs): A Panacea for Food Production and Poverty Alleviation, In: Popoola L., Ogunsanwo K., and Idumah F., (eds.), Forestry in the Context of the Millennium Development Goals, Proceeding of the 34th Annual Conference of the Forestry Association of Nigeria held in Osogbo, Osun State, Nigeria, 1: 412-415

Olajide O., Udo E.S., Out D.O., 2008, Diversity and population of timber tree species producing valuable Non-Timber Products in Two Tropical Rainforests in Cross River State, Nigeria, *Journal of Agriculture and Social Science*, 4(2): 65-68

Onyekwelu J.C., Adekunle V.A., Adeduntan S.A. 2005, Does Tropical Rainforest

ecosystem possess the ability to recover from severe degradation? In: Popoola L., Mfon P., and Oni P.I., (eds.), Sustainable Forest Management in Nigeria: Lessons and Prospects, *Forestry Association of Nigeria*, pp.145-306.

Pavithra, H.R., Gowda, B., Prasanna, K.T., Shivanna, M.B. 2013. Pod and seed traits in Candidate Plus Trees of *Pongamia pinnata* (L.) Pierre from Southern Peninsular India in relation to provenance variation and genetic variability. *Journal of Crop Science and Biotectnology*, 16(2): 131-142.

Sher, H., Khan, Z.D., Khan, A.U., Hussain, F., 2004. Ethnobotanical study on some plants in village Tigdari, district Swat, Pakistan. *Journal of Acta Botanica Yunnanica* 10 (5), 42-54

Sher, H., Al-Yemeni, M.N., Sher, H., 2010a. Forest Resource utilization assessment for economic development of rural community, Northern parts of Pakistan. *Journal of Medicinal Plants Research* 4 (12), 1197-1208.

P.K.L., 2004, Southeast Asian Biodiversity: An Impending Disaster, Trends in Ecology and Evolution, 19(12):654-660 http://dx.doi.org/10.1016/j.tree.2004.09.006

Turner I.M. 2001, The Ecology of trees in the tropical rainforest, pp.298, Cambridge University Press, Cambridge, UK http://dx.doi.org/10.1017/CBO9780511542206

Udo E.S., and Udofia S.I. 2006, marketing of *Chrysophyllum albidum* (Linn) fruits within the produce market in Uyo, Akwa Ibom State of Nigeria. *Global J. Pure Appl. Sci.*, 12: 307-313

Udo E.S., Olajide O., Udoh E.A., 2009, Life-form classification and density of plants producing economically valuable non-timber products in Ukpom Community Forest, Akwa Ibom State, Nigeria, *Nigerian Journal of Botany*, 22(1): 147-154

Udofia S.I., Jacob D.E., Owoh P.W., Samuel N.S., 2011, Steming environmental degradation: The afforestation approach, *Nigerian Journal of Agriculture, Food and Environment*, 7(1): 22-27]

Sodhi N.S., Kohl L.P., Brook B.W., Ng

(Manuscript received: 26th June, 2018; accepted: 23rd January, 2019).